

Camera Height	1.65m	Camera / Lens	Canon 5DS R / 50mm f/1.4 USM	Date taken	26.02.2021
m AOD	33.3m	Format	Panorama	Time	14:05
Elevation	230.57	Camera position	398757.94 396249.45	Conditions	50% Cloud, Good Visibility

90 degree cylindrical photograph Page should be printed at A1 width, A3 height (841 x 297	(mm) and		(PRoW LC	<u>2N/46 &amp; P</u>	ROWLON	1 /			Client	-
viewed at a comfortable arm's length (approx. 500mm).		Description	PUBLISH	Drawn	Checked	Reviewed	Authorised	Issue Date		hi
Drawing Suitability PUBLISHED	Status	Status	Revision	Drawn	Checked	Reviewed	Authorised	Issue Date		'en
			0	JW	1	EM	PG	15/07/20		



Project Title	Drawing Number	r TR010029/APP/						
The A57 Link Roads (previously known as Trans	Project	Project   OrlgInator   Volume						
Pennine Upgrade) (the scheme)		-		-		-		
Drawing Title			-		-	-		
Figure 7.9 - Winter Photograph (day) - Viewpoint 2	Location			Туре	Role	Number		
(Sheet 6 of 42)	<sup>Original</sup> A1	Scale: N/A	Project Ref. No:		Sheet:	6 of 39	Rev:	0




Camera Height	1.65m	Camera / Lens	Canon 5DS R / 50mm f/1.4 USM	Date taken	26.02.2021
m AOD	33.3m	Format	Panorama	Time	14:05
Elevation	194.64	Camera position	398661.28 395425.81	Conditions	50% Cloud, Good Visibility

90 degree cylindrical photograph		Description	View from	n PRoW L	ON/52 jun	ction with	Hyde Roa	ad (A57)
Page should be printed at A1 width, A3 height (841 x 29 viewed at a comfortable arm's length (approx. 500mm).	Status	Revision	Drawn	Checked	Reviewed	Authorised	Issue Date	
Drawing Suitability	Status	Description	PUBLISH	ED				
PUBLISHED		Status	Revision	Drawn	Checked	Reviewed	Authorised	Issue Date



The A57 Link Roads (previously known as Trans	Project		Origir	nator	Vo	ume			
Pennine Upgrade) (the scheme)			-		-		-		
Drawing Title				-		-	-		
Figure 7.9 - Winter Photograph (day) - Viewpoint 3	Location				Туре	Role	Number		
(Sheet 7 of 42)	<sup>Original</sup> A1	Scale: N/		Project Ref. No:		Sheet: 7	7 of 38	Rev:	0



Camera Height	1.65m	Camera / Lens	Canon 5DS R / 50mm f/1.4 USM	Date taken	25.02.2021
m AOD	33.3m	Format	Panorama	Time	14:14
Elevation	213.93	Camera position	399105.97 396009.71	Conditions	50% cloud, Good Visibility

90 degree cylindrical photograph Page should be printed at A1 width, A3 height (84 viewed at a comfortable arm's length (approx. 500		Status	View from residentia Revision		```	A6108) ad Lanes Reviewed	Authorised	Issue Date	_ Client
Drawing Suitability	Status	Description	PUBLISH	ED					england
PUBLISHED		Status	Revision	Drawn	Checked	Reviewed	Authorised	Issue Date	
			0	JW	1	EM	PG	15/07/20	

Project Title	Drawing Number	r TR010029/APP/	6.2						
The A57 Link Roads (previously known as Trans	Project	Project   OrlgInator				Volume			
Pennine Upgrade) (the scheme)		-		-		-			
Drawing Title			-	-	-				
Figure 7.9 - Winter Photograph (day) - Viewpoint 4	Location		Туре	e Ro	le Num	oer			
	<sup>Original</sup> A1	Scale: N/A	Project Ref. No:	Sh	eet: 8 of	39 Rev.	0		



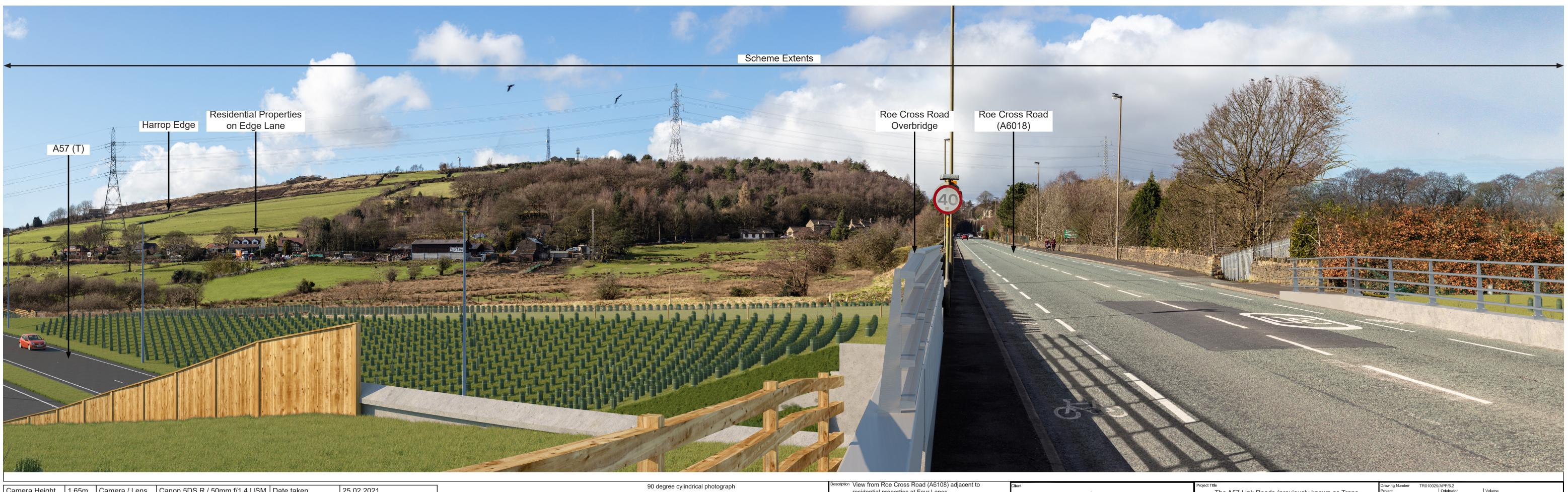
Camera Height	1.65m	Camera / Lens	Canon 5DS R / 50mm f/8 USM	Date taken	26.02.2021
m AOD	33.3m	Format	Panorama	Time	20:30
Elevation	213.93	Camera position	399105.97 396009.71	Conditions	Night time, clear

	90 degree cylindrical photograph		Description	View from	Roe Cro	ss Road (/	A6108) ad	liacent to		Client	
		_ 、 .		residentia		``	,				
	Page should be printed at A1 width, A3 height (841 x 297mm) and viewed at a comfortable arm's length (approx. 500mm).         Drawing Suitability       Status			Revision	Drawn	Checked	Reviewed	Authorised	Issue Date		hiat
				PUBLISHE	ED			•			' engla
	PUBLISHED		Status	Revision 0	Drawn JW	Checked	Reviewed EM	Authorised PG	Issue Date 15/07/20		engi



Figure 7.9 - Winter Photograph (night) - Viewpoint 4
(Sheet 9 of 42)

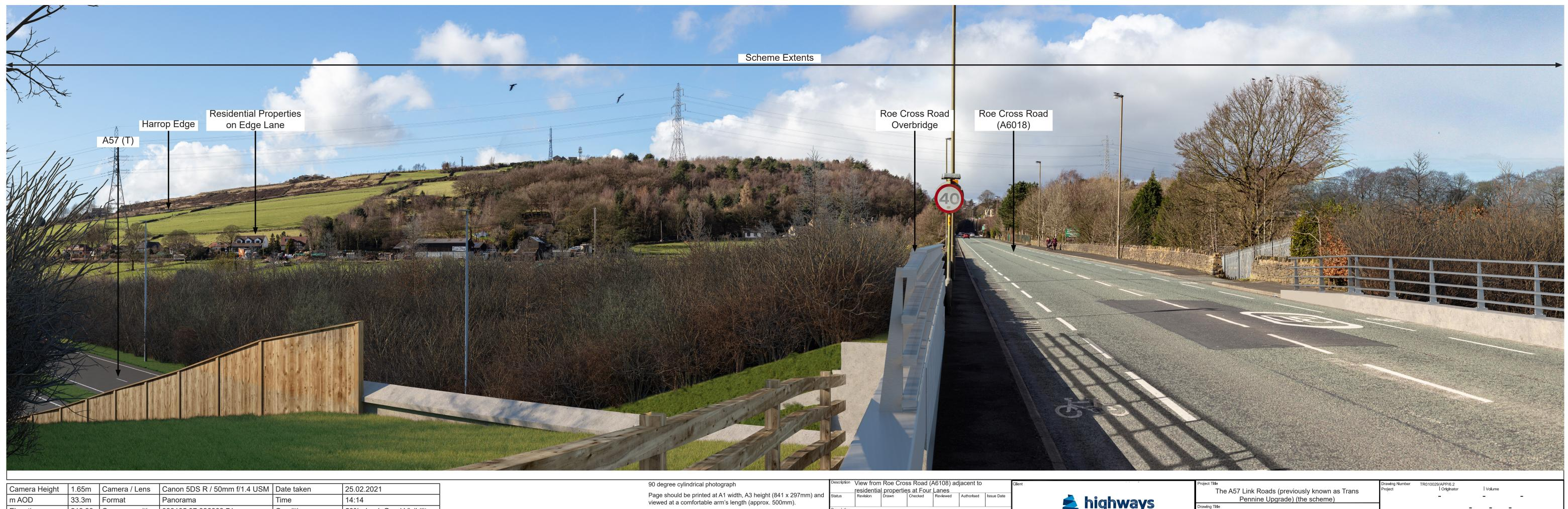
Tojeci		TOng	nator	1 / 0	Jume				
		-		-		-			
			•	- •	-	-			
.ocatlon				Туре	Role	Number			
Driginal A1	Scale:	N/A	Project Ref. No:		Sheet:	9 of 38	Rev:	0	



Camera Height	1.65m	Camera / Lens	Canon 5DS R / 50mm f/1.4 USM	Date taken	25.02.2021
m AOD	33.3m	Format	Panorama	Time	14:14
Elevation	213.93	Camera position	399105.97 396009.71	Conditions	50% cloud, Good Visibility

90 degree cylindrical photograph Page should be printed at A1 width, A3 height (841 x 297 viewed at a comfortable arm's length (approx. 500mm).	7mm) and		View from residentia Revision	Drawn	•	, ,		Issue Date	Client
Drawing Suitability	Status	Description	PUBLISH	ED	_				england
PUBLISHED		Status	Revision 0	Drawn JW	Checked	Reviewed EM	Authorised PG	Issue Date 15/07/20	

i lojot luo	Drawing Hambe	1110100		. <u>~</u>					
The A57 Link Roads (previously known as Trans	Project		Origi	nator	Vo	lume			
Pennine Upgrade) (the scheme)			-		-	Role Number			
Drawing Title					<b>-</b> ·	-	-		
Figure 7.9 - Winter Photomontage Year 1 - Viewpoint 4	Location				Туре	Role	Number		
(Sheet 10 of 42)	<sup>Original</sup> A1	Scale: N		Project Ref. No:		Sheet:	10 of 39	– Number	0



Camera Height	1.65m	Camera / Lens	Canon 5DS R / 50mm f/1.4 USM	Date taken	25.02.2021
m AOD	33.3m	Format	Panorama	Time	14:14
Elevation	213.93	Camera position	399105.97 396009.71	Conditions	50% cloud, Good Visibility

90 degree cylindrical photograph Page should be printed at A1 width, A3 height (841 x 297 viewed at a comfortable arm's length (approx. 500mm).		View from residentia Revision		(	,	Authorised	Issue Date	Client	hio	
Drawing Suitability PUBLISHED	Status	Description Status	PUBLISHE Revision	ED Drawn	Checked	Reviewed EM	Authorised	Issue Date 15/07/20		eng



Figure 7.9 - Winter Photomontage Year 15 - Viewpoint 4
(Sheet 11 of 42)

0,000	1 og.	inditor	1.00	1 tolano					
		-		-		-			
						-			
ocation				Туре	Role	Number			
<sup>riginal</sup> A1	Scale:	N/A	Project Ref. No:		Sheet: 11	of 38	Rev:	0	